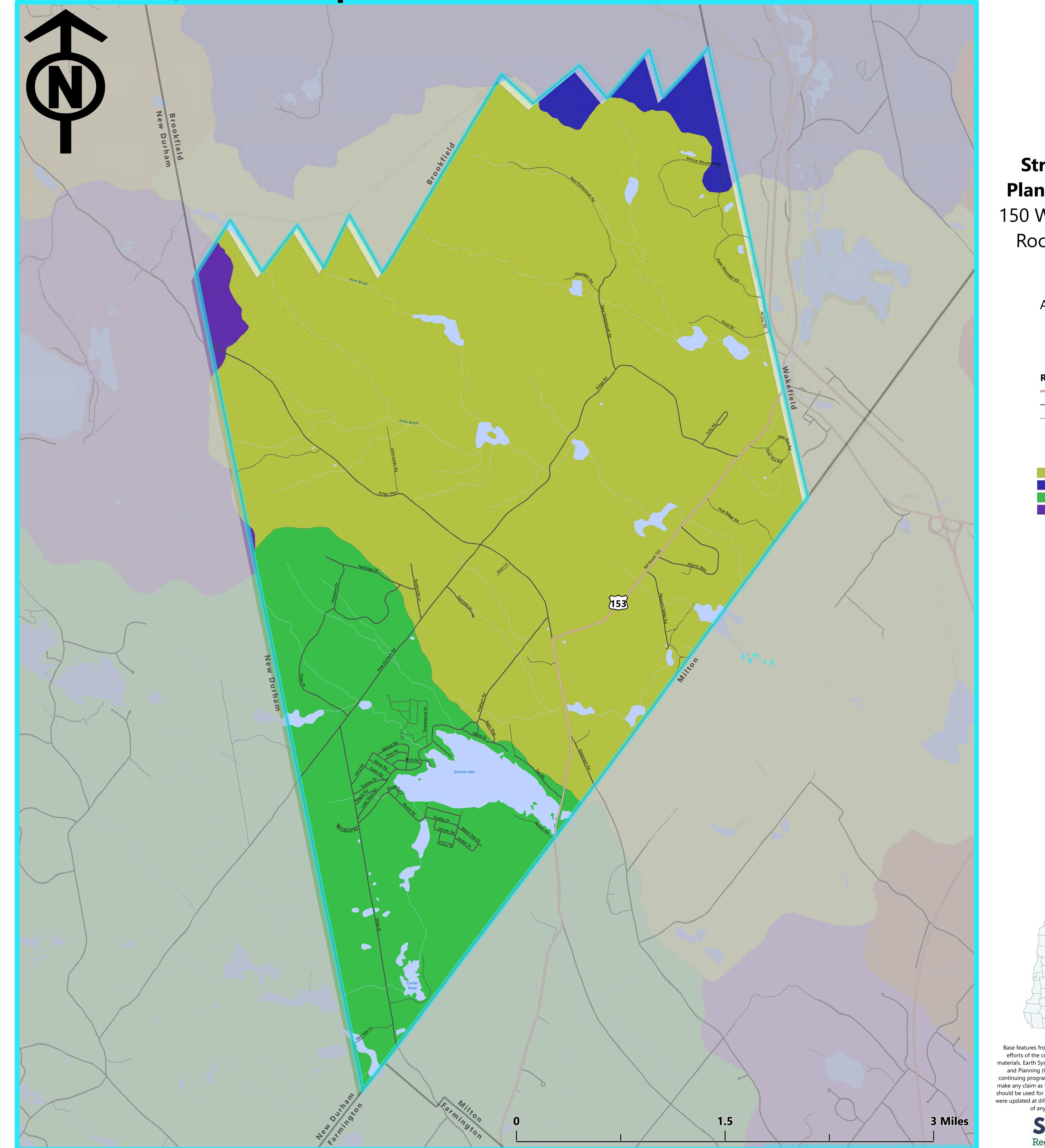
Middleton, New Hampshire: Watersheds

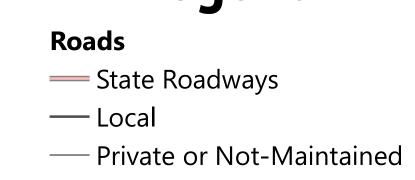




Prepared by **Strafford Regional Planning Commission** 150 Wakefield Street #12 Rochester, NH 03867 603-994-3500

> Author: Jackson Rand Date: 5/6/2022

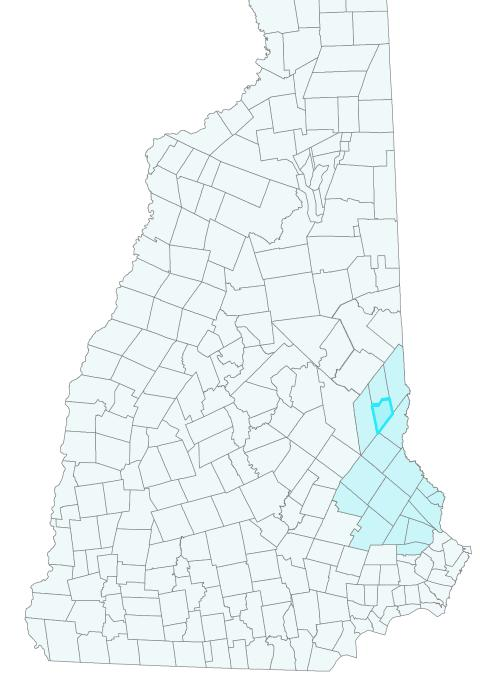
> > Legend



Watersheds

Branch River
Headwaters Branch River
Upper Cocheco River
Watson Brook-Alton Bay





Base features from NH GRANIT database. Digital data in NH GRANIT represent the efforts of the contributing agencies to record information from the cited source materials. Earth Systems Research Center (ESRC), under contract to the Office of Energy and Planning (OEP), and in consultation with cooperating agencies, maintains a continuing program to identify and correct errors in these data. Neither OEP nor ESRC make any claim as to the validity or reliability or to any implied uses of these data. Data should be used for planning purposes only. Data were derived from various sources and were updated at different timeframes, with varying levels of accuracy. Please notify SRPC of any errors or omissions. Base imagery from Bing and ESRI.

STR&FFORD Regional Planning Commission