

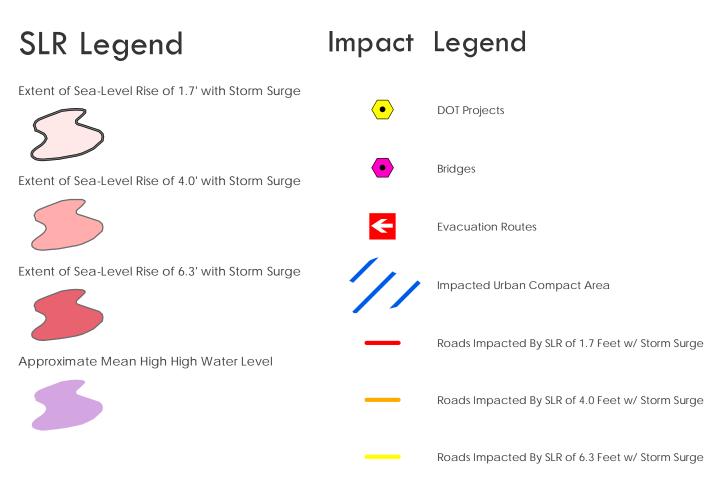
Road Asset Impacts: City of Dover **Road Name** Road Name Miles Impacted **Road Name** Miles Impacted **Road Class** Miles Impacted Bayview Road Gulf Road 0.06 Spaulding Turnpike NB Exit 5 off ramp 0.03 Boston Harbor Road Local/State Heaphy Lane Local Spaulding Turnpike NB Exit 6 on ramp State 0.05 0.07 0.01 0.61 Center Road Henry Law Ave Local Spaulding Turnpike S State Clearwater Drive Private 0.38 Hilton Park Road Local/Private 0.54 Spur Road Local 0.29 0.04 0.06 0.10 Cocheco Street Hilton Road Local US 4 on ramp State Cote Drive 0.26 Mill Street Local 0.04 US 4 WB off ramp State 0.64 Deborah Lane Private No Name Private Washington Street Local/State Dover Point Road Old Dover Point Road 0.02 Wentworth Terrace Local/Private Dover Point One-Way 0.04 Ramp from Spaulding to N Road State 0.02 Local Young Street 0.12 Eagle's Bay Drive River Street General Sullivan Bridge Road 0.04 Spaulding Turnpike N State 0.40

State & Municipal Roadways (miles)				Other Transportation Asset Impacts: City of Dover						
	Sea Level + Storm Surge Scenarios									
padway Type	1.7 feet	4.0 feet	6.3 feet	Impacted Asset	Metric	Metric Impact	General Location and Name			
ate	0.06	0.79	1.85							
	0.00	0.7 7		Urban Compact Areas	Acres	23.8	Downtown - Cochecho River Waterfront			
cal	0.48	1.35	2.22	Evacuation Routes	#	2	Route 16			
						2	Route 4			
•	0.37 0.91	1.47	Bridges	#	0	N/A				
ivate		0.91	1.47	Airports	#	0	N/A			
ot Maintained	0.00	0.00	0.00		#		Spaulding Turnpike/General Sullivan Bride			
	0.00			NHDOT Projects		3	Scammell Bridge over Bellamy River			
T . I D . I	0.01	2.05	F				Gulf Road over Salmon Falls River			
Total Road Miles	0.91	3.05	5.54	Climate Ready Culverts	#	0	N/A			

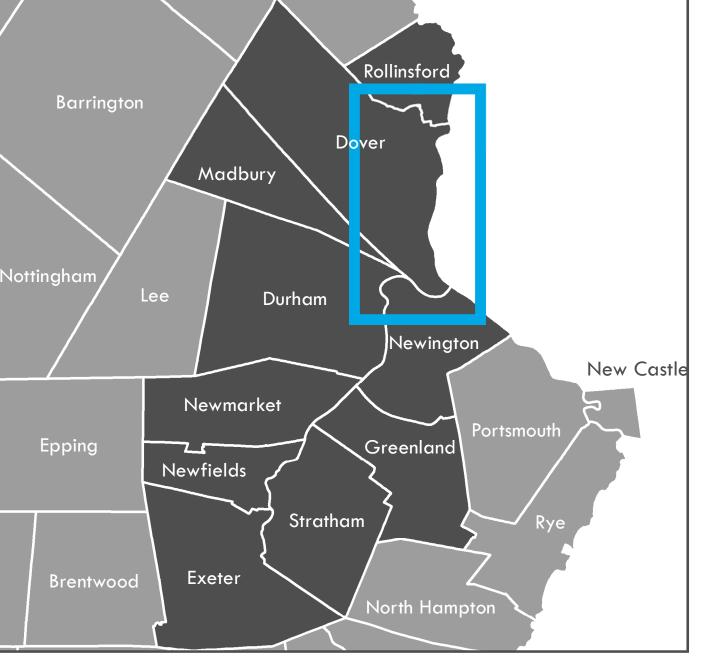
The Climate Risk in the Seacoast: Assessing Vulnerability of Municipal Assets and Resources to Climate Change (C-RiSe) project provides maps and assessments of flood impacts to infrastructure and natural resources in the coastal Great Bay region associated with projected increases in storm surge, sea level, and precipitation.

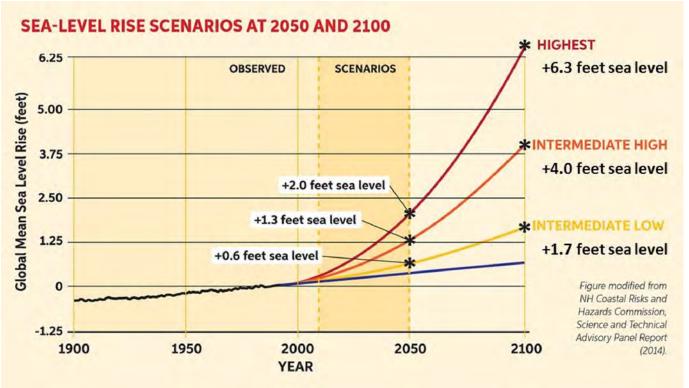
CITY OF DOVER

Map 6: Roads and Transportation Assets Sea-Level Rise + Storm Surge 1.7', 4.0', 6.3'



NHDOT projects were derived from various sources within the New Hampshire Department of Transportation and may have been updated at different times and with varying levels of accuracy. Given redundancies and the need to provide meaningful maps for planning purposes, SRPC generalized projects according to vulnerable areas. A more comprehensive list of impacted projects can be viewed within the community's vulnerability assessment chapter.





Sea-Level Rise Scenarios

Please note that the sea-level rise scenarios used in this assessment were derived from the Wake, 2011 report (refer to table of values below from this report). These scenarios were selected prior to the release of the Science and Technical Advisory Panel Report to the N.H. Coastal Risks & Hazards Commission, in August, 2014 [1]. While slightly different than the scenarios cited in that report, they yield coverage estimates that are within the mapping margin of error.

[1] Wake CP, Kirshen P, Huber M, Knuuti K, and Stampone M (2014) Sea-level Rise, Storm Surges, and Extreme Precipitation in Coastal New Hampshire: Analysis of Past and Projected Future Trends, prepared by the Science and Technical Advisory Panel (STAP) for the New Hampshire Coastal Risks and Hazards Commission.

	2050		2100		
	Lower	Higher	Lower	Higher	
Current Elevation of MHHW a,b	4.4	4.4	4.4	4.4	
100-Year Flood Height	6.8	6.8	6.8	6.8	
Subsidence	0.0	0.0	0.0	0.0	
Eustatic SLR	1.0	1.7	2.5	6.3	
Total Stillwater Elevation ac	12.2	12.9	13.7	17.5	

Table 13. Estimates (in feet) of future 100-year flood Stillwater elevations at Fort Point under lower and higher emission scenarios (relative to NAVD88) based on the statistical analysis presented in this report. Wake CP, E Burakowski, E Kelsey, K Hayhoe, A Stoner, C Watson, E Douglas (2011) Climate Change in the Piscataqua/Great Bay Region: Past, Present, and Future. Carbon Solutions New England Report for the Great Bay (New Hampshire) Stewards."

Prepared by the Strafford Regional Planning Commission 150 Wakefield St. Suite 12 Rochester, NH 03867 T: (603) 994-3500 E: srpc@strafford.org

Date: 1/13/2017 Author: MS/RP/JL/KP

Data sets were retrieved from the NH GRANIT database, December, 2015. Digital data in NH GRANIT represent the efforts of the contributing agencies to record information from the cited source materials. Earth Systems Research Center (ESRC), under contract to the Office of Energy & Planning (OEP), and in consultation with cooperating agencies, maintains a continuing program to identify and correct errors in these data. Neither OEP nor ERSC make any claim as to the validity or reliability or to any implied uses of these data.

The C-RiSe project is funded by the National Oceanic and Atmospheric Administration under the Coastal Zone Management Act (CZMA) Special Merit for FY 2015, authorized

under Section 309 of the CZMA

(16 U.S.C. § 1456b).





